

by Arak University, Iran (http://jwb.araku.ac.ir/)

DOI: 10.22120/jwb.2017.27137

Research Article

Habitat evaluation for Persian Gazelle in the Southern half of Markazi province, Iran

Amir Ansari

Departement of Environmental Sciences, Faculty of Agriculture and Natural Resources, Arak University, Arak, Iran. e-mail: a_ansari645@yahoo.com

Received: 1 July 2017 / Revised: 7 August 2017 / Accepted: 23 August 2017 / Published online: 25 August 2017. Ministry of Sciences, Research and Technology, Arak University, Iran.

Abstract

Markazi Province with its extended deserts and plains provides a suitable habitat for the Persian Gazelle. The habitat fragmentation due to the human-initiated activities is one of the major threatening factors against the species viability, especially Persian Gazelle. The present study is conducted using the MaxEnt method based on the maximum entropy or near to reality approach with 10 different variables and 30 focal points of Persian Gazelle. The study results show that a 215150.6 ha area equivalent to 14% in the southern half of Markazi Province covers a favorable habitat for the Persian Gazelle.

The ROC model specifies that the validity of habitat suitability model is 0.985, suggesting the superior performance of MaxEnt method. Among the development variables, the highest impact on the Persian Gazelle ecology is assigned to distance to mines variable (10 km) while the lowest impact is related to distance from unpaved road variable. Further, among the ecologic variables, the highest and lowest impacts were detected for slope (0-5%) and height variables, respectively. The main objective followed in the present work is the protection of the extant population, inter-

regional corridors, as well as live capturing, sending, and restoring the Persian Gazelle from other regions to Haftad Qolleh, West Haftad Qolleh, and Muteh.

Keywords: MaxEnt , *Gazella subgutturosa subgutturosa*, Habitat fragmentation, Haftad Qolleh.

Introduction

The destruction of natural habitats due to human activities is one of the most important threatening factors against the survival of many species. Then, the remaining areas as wildlife habitats are often very limited and separated by poor lands. The habitat fragmentation has many potentially destructive effects on the population residing in these areas including the population confinement and inter-population genetic exchange unfeasibility. Such effects result in an increase the endogamy, and in the long runs intensifies the extinction danger. Different species show a variety of reactions to the phenomenon based on their various characteristics and requirements (Malekian 2007).

As a consequence of habitat fragmentation, different areas with dissimilar geographic structures have been formed, which are incompatible to some of the habitat specialist species. The strongest threatening factor posed to the biodiversity is the habitat isolation and fragmentation since it can not suffer damages which imposed to the habitat while there is no enough buffer areas to diminish the effect of the threatening forces (Fahrig 2003). The The percentage of variables contribution in the habitat evaluation for Persian Gazelle using the MaxEnt method (Table 1) reveals that the distance from the irrigated farm variable and then the slope variable have the highest contribution to the model while the smallest impact is related to the distance from unpaved road variable.

method is one of the most common algorithms for machine-based learning. The principal of MaxEnt method is based on the maximum or close to reality entropy. Shannon (1984) describes the entropy as a criterion for the number of involved choices in the case of an event occurrence (Behdarvand 2012). Determining the status of distribution of wildlife species, habitats under their occupation, and habitats favorable for species is of great importance in the wildlife management. One approach for modeling the habitat suitability of Persian Gazelle (Gazella subgutturosa subgutturosa) is to apply the Multi-Layer Perceptron (MLP) neural network (Karami et al. 2016). Knowing the distribution of this species and its habitat requirements is important in designing efficient conservation measures for its rehabilitation (Bagherirad et al. 2014). According to the International Union for Conservation of Nature, the Persian Gazelle is classified as a vulnerable species (IUCN 2015). Presently, three species of the Gazella live in Iran. Among these species, only G. S. Subgutturosa there lives in the Markazi Province (Ziaie 2008). Mouteh Wildlife Refuge area is known as one of the most important and suitable habitats with the largest population of Persian Gazelle (G. S. Subgutturosa) in Central Iran (Hazeri et al. 2009). In the last three decades, the habitat and population of Persian Gazelle have been reduced severely and this species disappeared in most plains of Markazi province. Presently, only few Persian Gazelles exist in the plain of Cyan (West Haftad Qolleh) and Isfahan's Muteh area and in the Mahallat and Delijan in the Markazi province (Ansari

2009). The main objective of this study is to evaluate the habitat of Persian Gazelle (G. s. subgutturosa) in the southern half of Markazi Province (Iran) and provide management solutions.

Material and methods

Study Area

The study was undertaken from May 2016 to May 2017 in a 1536790 ha area in the southern part of Markazi Province. The study zone included the protected area of Haftad Qolleh with 97,437 ha area and the plain of Cyan (West Haftad Qolleh) with 20 Persian Gazelle population in Isfahan's Mouteh wildlife habitat, Markazi Province with 60,000 ha area with a 4000 Persian Gazelle population, Jasb's wildlife habitat in Delijan with 17,234 ha area, Rasvand's wildlife habitat in Shazand with 1,067 ha area, the protected area of Alvand in Khomain with 8618 ha area, and the protected area of part of Qom Palang Darreh in Markazi Province with 31,735 ha area. Due to the road construction activities, mining activities. changes in land use, etc., the corridors connecting the adjacent areas have interrupted the Persian Gazelle population, making it impossible for them to traverse across the adjacent areas.

Modeling approach

At first, the study region was modeled in the form of a raster map with 100×100 pixel size and a 1:50000 scale. Then, the dependent variables (presence of studied species and absence of studied species) were collected. In order to develop the species presence map, the field survey and observation data (30 focal points of Persian Gazelle) of the species were recorded using a GPS device. Afterward, the independent ecological variables including topographic features (slope angle, and height), ecological data, and the impacts of humanbased activities (distance to the human-built locations, roads congestion, a:nd mines) were identified. The MaxEnt method is based on the comparison of the ecological features of the species presence points with the ecological features of the region as a whole. Data analysis was performed using MaxEnt data preparation, data verification, data correlation, habitat suitability mapping, models validation, and habitat suitability map classification were also carried out (Phillips et al. 2006).

Results

The percentage of variables contribution in the habitat evaluation for Persian Gazelle using the MaxEnt method (Table 1) reveals that the distance from the irrigated farm variable and then the slope variable have the highest contribution to the model while the smallest impact is related to the distance from unpaved road variable. Based on jackknife test (Fig. 1), the most significant variables are distance to the mines, terrain slope, distance from irrigated farms, and distance from unpaved roads in the order of their appearance (Fig. 2).

Table1. Percentage contribution and significance of each variable in the habitat evaluation for Persian Gazelle (DFI: distance from irrigated farms, DFA: distance from Asphalt roads, DFD: distance from dry farms, DFM: distance from mines, DFP: distance from paved roads, DFC: distance from cities, DFR: distance from all roads, DFU: distance from unpaved roads).

Variabl e	Percent	Permutatio	Optimal
	contributio	n	condition
	n	importance	S
slope	19.7	24.1	0-5%
DFI	18.8	1	4Km
DFA	16.2	39.8	10Km
DFD	14.9	12.9	10Km
DFM	12.8	6.6	10Km
DFP	5.5	4.8	2Km
Height	3.9	0.8	2Km
DFC	3.5	1.7	5Km
DFR	3.3	6.5	100m
DFU	1.4	1.8	100m

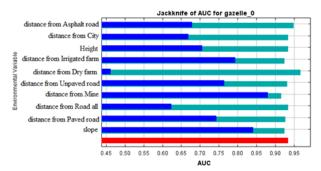


Figure 1. The jackknife test results for the significance of each variable in the habitat evaluation for Persian Gazelle

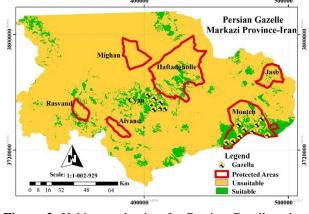


Figure 2. Habitat evaluation for Persian Gazelle using MaxEnt method in the southern half of Markazi Province, Iran.

According to the MaxEnt method, suitable habitat area is 215,151 ha (14%) while the ROC validity is 0.985 (Fig. 3).

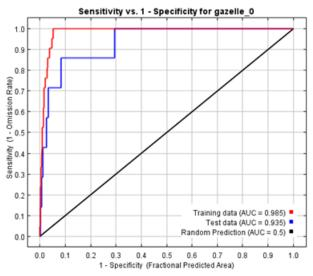


Figure 3. The ROC validity of habitat evaluation for Persian Gazelle based on MaxEnt method.

The percentage and suitable habitat area of the model using the MaxEnt are present in Table 2.

Table 2. The percentage and area of habitat evaluation

 for Persian Gazelle using the MaxEnt method

Classes	MaxEnt	
	Area(ha)	Percent
Sutiable	215150.6	14
Unsutiable	1321639.4	86
Total	1536790	100

Comparing the models' validity in Table3 shows that the validity of the maximum entropy model is 0.985, suggesting that the MaxEnt model has a better predictability for the presence points with the probability of 985% that confirms its high validity.

Table 3. The ROC and criterion error for the MaxEnt

Model	MaxEnt	
AUC±S.E.	0.985 ± 0.08	

Discussion

The ROC model specifies that the validity of habitat suitability model is 0.985 indicating the superior performance of MaxEnt method (Giovanelli et al., 2010). Among the humanbased development activities variables, the highest rates are related to the distance from Irrigated farm (18.7), the highest significance is determined for rainfed distance from asphalt road (39.8), the highest optimum distance is obtained for distance from mines variable (10Km), and the lowest contribution is assigned to distance from unpaved roads (1.4) (Karami et al., 2016). On the other hand, the lowest significance is determined by the distance from unpaved roads and the lowest distance from the optimum condition is obtained for unpaved roads (100 m). For the ecological variables, the highest contribution rate (19.7), significance (24.1), and distance from the optimum condition (0-5%) are assigned to slope, while the lowest contribution rate (3.9), significance (0.8), and distance from the optimum condition (2 km) are obtained for height parameter (Ying

al., 2010). Accordingly, among et the development variables, the highest effect on the Persian Gazelle habitat is related to distance from mine while the lowest effect is assigned to unpaved roads. Moreover, among the ecology variables, the highest and lowest impacts are related to slope and height, respectively (Bagherirad et al., 2014). The gazelles in Iran are worthy of strong research and conservation efforts as they are currently endangered. If conservation efforts are not implemented for this species in the near future, its status could be changed to the Extinct (EX) category (IUCN, 2015). In the Markazi province, habitats of this species have been fragmented into multi patches located near human-based activities. Therefore, compared to other wild herbivores like wild goats and sheep, gazelles have been more exposed to risk from human activities (Ansari, 2009). Knowledge of the ecology of the Persian Gazelle and their biological parameters required for effective conservation measures are currently not enough in Iran.

Recommendations: The protection of the extant population, restoring, and creating the migratory corridors and enhancing the regional security for linking the populations, especially in Mouteh and Haftad Qolleh regions are necessary. Because of the high rate of reduction in the genetic diversity in Mouteh and West Haftad Qolleh regions, urgent measures are required to make to perform a genetic study of the adjacent habitats and the identification of the closest genome to these populations. In this way, some of them will be live captured and sent to the identified regions. Preparing the Persian Gazelle restoration plan in other habitats of Markazi province, especially Haftad Qolleh and The Cyan plain in the West Haftad Qolleh would be also considered in the future works.

Acknowledgment

All personnel and the General Directorate of Environment Markazi Province and Arak University who have collaborated with me in this study is appreciated.

References

- Ansari A. 2009. Monitoring Ecosystems and Natural Habitats of Markazi Province Identification of Degraded and Vulnerable Habitats . Journal of Iran DOE (in persian) 47:22-32.
- Behdarvand N. 2012. Modelling of recent wolves (*Canis lupus*) attack on human and livestocks in Hamedan province. A thesis submitted to the fulfilment of Master of sciences, Faculty of Natural Resources Department of Environmental Sciences, Tehran University.
- Fahrig L. 2003. Effects of habitat fragmentation on biodiversity. Annual Review of Ecology Evolution and Systematic 34:487-515.
- Giovanelli J.G.R., De Siqueira M.F., Hadad C.F.B., Alexandrino J. 2010. Modeling a spatially restricted distribution in the Neotropics: how the size of calibration area affects the performanceof five P-O methods. Ecological Modelling 221:215–224.
- Malekian M. 2007. Effects of habitat fragmentation on the genetic diversity and population structure Petaurusbreviceps species in southeast Australia. Th National Biotechnology Congress of Iran.
- Phillips S.J., Anderson R.P., Schapire R.E. 2006. MaxEnt modeling of species geographic distributions. Ecological Modelling 190: 231-259.

- Ziaie H. 2008. A Fied Guide to the Mammals of Iran. Tehran, Publishers: Wildlife Reconnaissance Center 419p.
- IUCN Red List of Threatened Species. http://www.iucnredlist.org.
- Ying L., Wenxuan X., Weikang Y., Jiangfang Q., Wei L., Canjun X. 2010. Habitat Suitability Assessment of *Gazella* Subgutturosa in Kalamaili Moun-Tain Nature Reserve. Acta Theriologica Sinica 30(1): 11-20.
- Bagherirad E., Salmanmahiny A.R., Ahmad N.,
 Abdullah M., Erfanian B. 2014. Predicting
 Habitat Suitability of the Goitered Gazelle
 (G. s. subgutturosa) using Presence-Only
 Data in Golestan National Park, Iran.
 International Journal of Biological Sciences
 and Applications 1(4): 124-136
- Karami P., Kamangar M., Hosseini M .2016.
 Modelling of Habitat Suitability of Persian
 Gazella (G. S. Subgutturosa) In Qaraviz No
 Hunting Area and Kermanshah Province by
 Using Artificial Neural Networks. Journal of
 Animal Sciences (Iranian Journal of
 Biology) 29 (3): 45-49
- Hazeri F., Hemami M., Khajeedin S. 2009. Use of plant communities by Persian Gazella (*G. S. Subgutturosa*) in Mouteh Wildlife Refuge. Science and Technology of Agriculture and Natural Resources 13 (48): 427-435